

Vol. 1 (2025), Issue 2 (February): EXTRA

Common Practice and Sharing Session Time:
Give and Take

Intelligent Robotic

- Delivery Robot
- Disinfection Robot
- Cleaning Robot
- Customized
- Sales and Marketing
- Maintenance and Support
- Technology transfer/Training
- Partnership

STEM Education (STREAMLAB 4.0)

- Robotic Arm (Dobot)
- Humanoid (LEJU Aelos)
- 3D Printing & 3D Modelling Software
- Augmented Reality (AR)
- Laser Engraving
- DIY Mini Projects
- Computer Vision (AI)
- Automation
- Programming (Java, Phyton, ROS, Block)
- Hardware (Arduino, Raspberry, ESP32..)
- Training and Sharing Knowledge

Geospatial (GIS)

- Technology R&D and Application
- Dashboard/Platform Development
- Database/Big Data and Integration
- Experience Gallery/Command Center



Urban Farming

- Hydroponic system
- Monitoring system
- Al and IoT Development
- Sales and Marketing

Smart City



- Event showcase
- Partneship/Consortium collaboration
- Product Talk/Technology sharing/Consultancy
- Grant, Tender and paperwork
- Course/Knowledge gathering

Research and Development

- R&D matching grants
- AI, Robotic, IoT and Smart City components
- Collaboration and partnership
- Technology/Service provider

Training and Consultancy

- Industrial panel jury (Expo/FYP/Competition)
- Digital-Entreprenurship
- Internship programme/Talent Development
- University-Industry visit
- Corporate Sosial Responsibilites (CSR)
- Environmental, Social, and Governance (ESG)
- Knowledge Sharing/Consultancy

Source: Vol. 1 (2025), Issue 1 (Januray): EXTRA









CTSB	Name	email	Торіс
JB	Yusuf	yusufjohari@cybersolution.com.my	Al for Personal Creativity
KL	Faizul	faizul@cybersolution.com.my	Automate your work with n8n
K.Trg	Aqilah	aqilahazman@cybersolution.com.my	Components of GIS
K.Trg	Syafiqah	syafiqahissham@cybersolution.com.my	Power up data with Power BI

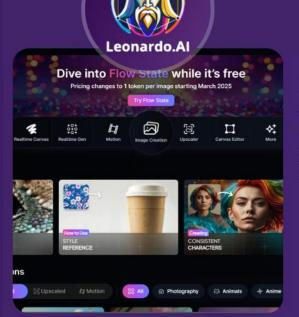


Al for Personal Creativity <a> Unleash Your Inner Artist with Al!



CYBERSOLUTION

This month, we're exploring free AI tools that make creativity fun, fast, and accessible. Whether you're an experienced creator or a beginner, these tools will help you turn your ideas into reality and no complicated skills required. Let's dive in and get creative! *



Leonardo Al

Transform your ideas into stunning visuals! Generate unique artwork, illustrations, and images from simple text descriptions effortlessly.

- Key Features: Text-to-image generation, customizable styles, high-resolution outputs.
- Use Case: Create custom illustrations for your projects, social media, or digital content.





Suno Al

Create original music tracks in minutes and no musical experience needed!

- Key Features: Al-generated music, adjustable genres and moods.
- Use Case: Craft a unique soundtrack for your video, podcast, or personal project.

Get started at: leonardo.ai

Get started at: suno.com

Transform your ideas into reality with these powerful Al tools



AUTOMATING WORK WITH N8N:

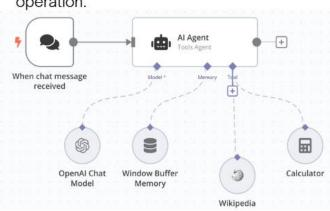




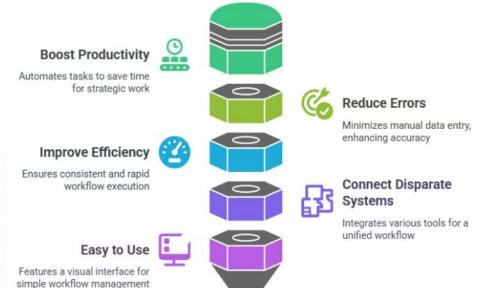
Are you spending too much time on repetitive tasks? Introducing n8n, a powerful and user-friendly automatic platform that can revolutionize how we work. n8n allows us to create automated workflows, connecting differe apps and services to handle tasks automatically, saving time and boosting efficiency.

What is n8n?

n8n is a low-code platform that lets you design and run workflows to automate tasks across various applications. Imagine connecting your email, CRM, databases, and more to create seamless processes using a visual interface. It allows users to create workflows by connecting different "nodes," each representing a task or operation.



Key Benefits of n8n Automation:



EXAMPLE USE CASES FOR COMPANY:







Schedule posts and track engagement on platforms.



Automate task creation and deadline reminders



Geographic information system (GIS)



GIS is a computer system for capturing, storing, querying, analysing, and displaying geospatial data. Geospatial data describe both the locations and characteristics of spatial features.



Components of a GIS



Hardware

Any device can be used to access GIS applications.



Software

Any program either commercial or open source.



People

GIS professionals using dedicated GIS solutions.



Data

Any spatial or non-spatial data that is managed, stored, analysed, and distributed.



Method

Various analytical and processing techniques used to interpret and manipulate geographic data.





POWER UP YOUR DATA WITH POWER BI



Why Power BI?

User-friendly

Centralized data view

Real-time insights

Improved reporting & analysis

Data-driven decisions

Power BI is a powerful tool for data visualization and business intelligence which can help to turn raw data into interactive dashboards and reports that are easy to understand and use.

Data Engineering

Data warehouse dashboard

Data pipeline monitoring

IT & System Engineering

IT asset inventory dashboard

Infrastructure monitoring

Finance

Financial reporting

Investment analysis

Power BI Capabilities

Human Resources

Recruitment analysis

Employee data dashboard

Smart City

IoT device monitoring dashboard

Crime mapping and analysis











CYBERPORT CYBER ROBOTICS CYBERSOLUTION TECHNOLOGIES





Kuala Lumpur

15 & 16, 2nd Floor Resource Centre, IIC, Technology Park Malaysia, Lebuhraya Puchong-Sg. Besi, Bukit Jalil, 57000 Kuala Lumpur

+ 6019-321 6866



Johor Bahru

Level 8 & Level 30, Menara MSC Cyberport, No. 5, Jalan Bukit Meldrum, 80300 Johor Bahru, Johor Darul Ta`zim, Malaysia

4 + 607-276 1251

I + 607-278 1251 (Fax)



Kuantan

Level 6H, Level 6 Menara Zenith, Jalan Putra Square 6, 25200, Kuantan, Pahang

+ 609-9531 6008



Terengganu

Pusat Sains & Kreativiti Terengganu (Kamar Ar-Rayyan) Kampung Laut Chendering, 21080 Kuala Terengganu, Terengganu

+ 6019-321 6866



Sarawak

Private Suite 5, Ground Floor, Block B, TEGAS DIGITAL VILLAGE, Sama Jaya High Tech Park, 93350 Kuching, Sarawak

+ 6010 564 8700



Indonesia International

Jl. Ring Road Utara Ngringin, Condongcatur, Kec. Depok, Kabupaten Sleman, Daerah Istimewa Yogyakarta 55283, Indonesia